



## Pukupuku travel

PukuPuku Travel is the result of the collaboration of two passionate about trekking in the majestic mountains of the Peruvian Andes: Ricardo Reategui, whose training was forged in the fascinating volcanic region of Arequipa, and Ibeth Bocangel, a proud representative of the capital of the ancient Inca Empire, Cusco. Both are experts in the tourism industry; she excels in commercial and administrative areas, while he specializes in security and wilderness care. In 2013, they decided to pool their talents and resources to offer an unparalleled selection of programs that encompass adventure, trekking. archaeology. culture, gastronomy and community-based tourism. Since its inception, their focus has been firmly oriented towards eco-responsible tourism, with a clear commitment to generating a positive social impact.

PukuPuku Travel has made a thorough selection and training of its team of experts, including travel consultants, cultural and mountain guides, reservation executives, cooks, porters, among others. For 10 consecutive years, we have had the honor of being the official operator of the renowned Inca Trail, an achievement that has been reflected in several awards and certifications granted by both national and international organizations.

Every year, PukuPuku Travel welcomes travelers from all over the world who wish to get to know Peru in an authentic and serene way, respecting the environment and local cultures.





# **A.-MOST REQUESTED**

# 01.- INCA TRAIL FOR ALL 2D1N

The Inca Trail is a celebrated jewel of South America. The 2-day version stands as the ideal choice for travelers with limitéd time who yearn to reach Machu Picchu through the iconic Sun Gate.

#### **ROUTE:**



- Minimum altitude: 2100 masl
- Maximum altitude:2,720 masl
- Duration: 6h hike
- 🥦 Distance: 8 mi / 13 km







## **02.- INCA TRAIL 4D3N**

The unique hiking trail in Peru. This fascinating tour will dazzle you with the diversity of its landscapes and the majestic mountains that rise, surrounded by clouds that seem to be at your fingertips.

#### **®** ROUTE:

Cusco KM 82

co 82 Huayllabamba Pacaymayo Wiñayhuayna



Machu Picchu



Ollantaytambo



Return to Cusco





Maximum altitude: 4215 masl

Duration: 7 hours of walking per day approximately

🥙 Distance: 27 mi / 43 km





## **A.-MOST REQUESTED**

## 03.- TREK SALKANTAY & MACHUPICHU 5D4N

This trek represents the most acclaimed alternative option to the traditional Inca Trail. This trek traverses stunning landscapes ranging from soaring Andean mountains to lush rainforests.

#### ROUTE:

Cusco Challacancha

Chaullay Santa Teresa Machu Picchu Machu Picchu Return to Cusco











Minimum altitude: 2850 masl

Maximum altitude: 4650 masl

Duration: 5-10 hours

Distance: 37 mi / 60 km









# 04.- TREK LARES TREK & MACHUPICHU 4D3N

This captivating hike gives us the opportunity to explore the majestic regions of the Urubamba mountain range. In addition, it immerses us in an authentic encounter with the vibrant Andean communities of Peru.

#### **® ROUTE:**

Cusco Lares Huacawasi Patacancha Machu Picchu Machu Picchu Return to Cusco













Maximum altitude: 4500 masl

Duration: 2-6 hours of walking per day approximately

Distancia: 32 km



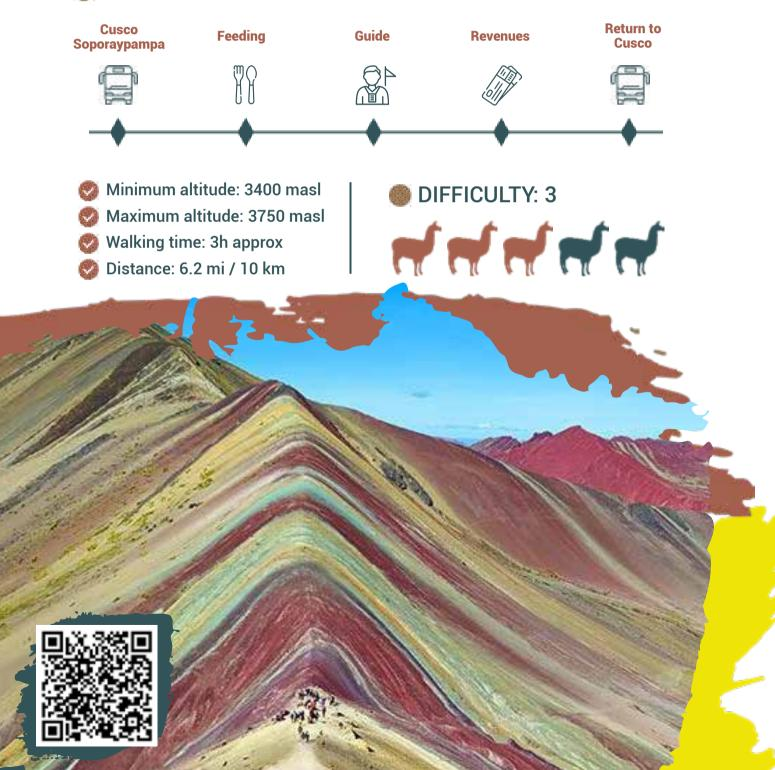


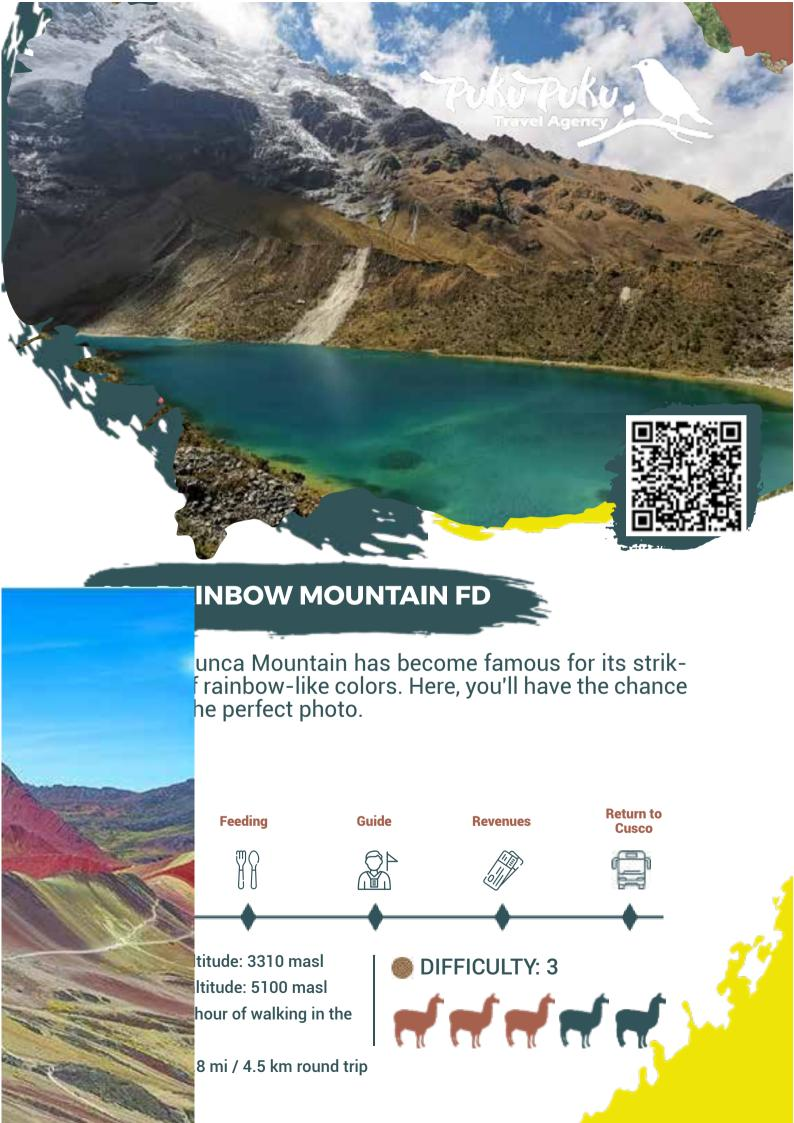
# **A.-MOST REQUESTED**

## **05.- HUMANTAY FD**

The Humantay Lagoon shines as one of the most recent and captivating tourist attractions in the Cusco region. This exciting hike guides us to one of the most impressive natural scenery of the Salkantay mountain.





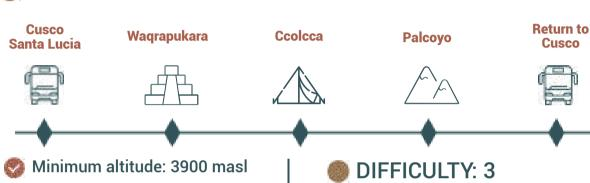


#### **B.- NEW ADVENTURES**

# 01.- WAQRAPUKARA & RAINBOW MOUNTAIN 2D1N

The Wakrapukara and Palcoyo tour aims to merge two destinations into a single trip, maximizing your time and allowing you to enjoy two unique landscapes: a stunning canyon and a majestic mountain of colors.

## **®** ROUTE:



Maximum altitude: 4950 masl

Duration: 2:45 - 3 hours per day

🔇 Distance: 5km per day approx







# 02.- PEROLNIYOC FD

The Tunupa Waterfall trek invites you to immerse yourself in a natural experience in the surroundings of the community of Socma. Perolniyoc is a place where the natural beauty of the waterfall merges seamlessly with the majesty of the archaeological sitethat crowns it.

### **®** ROUTE:

Cusco Sojma Feeding Guide Revenues Return to Cusco

Minimum altitude: 3320 masl
Maximum altitude: 3626 masl

Duration: 3 hours
Distance: 6 km





### **B.- NEW ADVENTURES**

## **03.- RAINBOW MOUNTAIN - PALCOYO**

Palcoyo Mountain joins the renowned list of stunning colorful mountains in the region. Offering a more leisurely pace walk, it is a place where the characteristic colors of the region envelop you.


#### ROUTE:



- Minimum altitude: 3500 masl
- Maximum altitude: 4950 masl
- Duration: 1 hour hike
- Distance: 2.5 mi / 4 km round trip







# 04.- MAGICAL LAGOONS OF PISAQ 2D1N

For two days, we invite you to explore three lagoons full of stories and secrets. This itinerary is perfect for those looking for an adventurous experience immersed in a natural and magical environment. Get ready to experience unforgettable moments!

## **®** ROUTE:



~~~

🥙 Maximum altitude: 4450 masl

Time: 5 hours approx

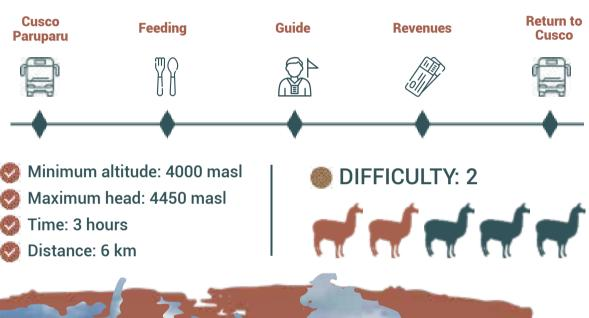
Distance:14 km

### **B.- NEW ADVENTURES**

# 05.- MAGIC LAGOONS OF PISAQ FD

The Pisaq Magic Lagoons trek takes us to an unparalleled experience in the places surrounding the community of Paru Paru, where we will explore the Kinsacocha lagoon, full of stories and secrets.

#### **®** ROUTE:







# 06.- HUCHUY QOSQO 3D2N

This hike gives us the opportunity to explore the fascinating regions of the Urubamba mountain range. Throughout our journey, we'll delight in breathtaking views and immerse ourselves in the Inca archaeological remains.

## **®** ROUTE:



Minimum altitude: 3400 masl
Maximum altitude: 4435 masl

Duration: 14 hours

🔇 Distance: 17 mi / 28km





## **B.- NEW ADVENTURES**

# 07.- 4D3N MINI CRUISE WHITE RANGE

A unique hiking experience thatharmonizes captivating landscapes, rich history and the beauty of nature. It takes place in the northern area of the majestic Peruvian mountains, guaranteeing maximum security in the region.

#### **ROUTE:**

Huaraz Chavin Laguna Purhuaycocha Pateria San Bartolomé Quebrada Tayancocha

Guide

Revenues

Return to Cusco











- 🥝 Minimum altitude: 3140 masl
- Maximum altitude: 4500 masl
- Duration: 5-6 hours per day
- Distance: 56 km / 34 miles

DIFFICULTY: 4



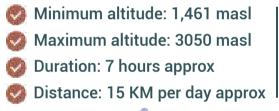


## **C.- CHALLENGES**

# **01.- TREK CHOQUEQUIRAO 4D3N**

Known as the "brother of Machu Picchu," this destination is a paradise for hiking enthusiasts, as it guides you through canyons until you reach an Inca site that is in a perfect state of preservation. A challenging adventure awaited you.







**DIFFICULTY: 4** 





# **02.- TREK AUSANGATE 5D4N**

Ausangate stands out as the premier high mountain hiking destination, an unparalleled experience for nature and adventure lovers. Offering stunning mountain panoramas, dazzling turquoise blue lakes and formidableglorias. This paradise is located southeast of the city of Cusco.

#### **®** ROUTE:

Cusco Tinki Upis Laguna Ausangate Jampa



**Ausangate** 



Return to Cusco



Minimum altitude: 2040 masl

Maximum altitude: 5075 masl

Duration: 5 hour hike per day

🧖 Distance: 37 mi / 60 km





## **C.- CHALLENGES**

## 03.- AUSANGATE + RAINBOW MOUNTAIN 5D4N

A thrilling journey through breathtaking mountain landscapes, majestic canyons, rejuvenating hot springs, dazzling turquoise blue lakes, towering glaciers and, to top it off, the jewel in the crown: the mountain of colors.

#### **ROUTE:**

Cusco Tinki Upis Laguna Ausangate Jampa



Rainbow Mountain



Return to Cusco





Maximum altitude: 5075 masl

Duration: 6-7 hours hike per day

Distance: 37 mi / 60 km



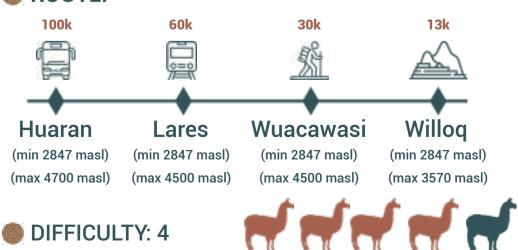






Andes Race is an exhilarating controlled adventure unfolding in the stunning Sacred Valley of the Incas, offering distances of 100K, 60K, 30K, and 13K for daring athletes. Inspired by ancestral traditions, this mountain ultra marathon blends competition with a deep connection to nature, while Cusco establishes itself as an epicenter of adventure sports. Experience challenges, breathtaking landscapes, and the unique energy of this region at Andes Race. Are you ready to join this thrilling journey?

### **ROUTE:**



# 01.- DISCOVERING THE LOST CITY OF THE INCAS 10D9N

Feeding

**Flight** 

This exciting 10-day itinerary will immerse you in the most influential civilization in all of South America, as well as explore the recently discovered wonders, all enriched with an authentic immersion in the picturesque communities of the Peruvian Andes.

Revenues

### ROUTE:

Bus

Guide





## 02.- ADVENTURE AND NATURE WITH THE FAMILY 18D17N

This exciting 18-day tour gives your family a unique opportunity to explore the main points of interest in a fun and magical way, as well as discover new routes in southern Peru.

#### RUTA:

| Bus | Guide | Revenues | Feeding | Flight   |
|-----|-------|----------|---------|----------|
|     | 4     |          |         |          |
| -   | _     |          |         | <b>—</b> |

#### **E.- CULTURAL CLASICS**

# 01.- CITY TOUR FD

During this tour, you will be able to immerse yourself in the magical essence of the Inca culture while visiting the most significant archaeological sites.









# **02.- SACRED VALLEY FD**

The Sacred Valley of the Incas, the true cradle of this ancient civilization, is one of the most captivating tourist destinations in all of South America.

### **ROUTE:**

Guide **Feeding** Bus **Bus Cusco** Revenues

- Minimum altitude: 2792 masl
- Maximum altitude: 3400 masl

vehicle





## **E.- CULTURAL CLASICS**

# 03.- CHINCHERO-MARAS-MORAY FD

We invite you to an extraordinary excursion that will unveil the mysteries of the ancient Inca culture. In addition, it will allow you to marvel at breathtaking landscapes, all in the Sacred Valley of the Incas.

#### ROUTE:



Minimum altitude: 3400 masl

🥘 Maximum altitude: 3750 masl









Are you ready to live the experience? Marvel with your own eyes at the astonishing Inca wonder.

### **® ROUTE:**

Bus Guide Revenues Train Bus Cusco

- Minimum altitude: 2040 masl
- Maximum altitude: 5060 masl
- Duration: 1 h 30 min approx



